



Wednesday, May 21, 2025

Memorandum

TO: Chehalem Park and Recreation District Board of Directors

FROM: Clay Downing, AICP, Superintendent

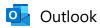
SUBJECT: Supplemental materials received for 5/22/25 Board Meeting

The District has received additional materials related to the Board Meeting scheduled to occur on May 22^{nd} . The items listed below are attached to this memorandum. Please add these materials to your agenda packet materials. The additional materials include:

- Correspondence from Habitat for Humanity requesting CPRD support for their application to the City of Newberg for Construction Excise Tax Fund monies to be used in an affordable housing related project;
- Correspondence from Bob Travers and Lessie Dale on behalf of Newberg Early Bird Rotary
 Club requesting sponsorship support for the Rotary Club's upcoming golf tournament hosted at the District's Chehalem Glenn Golf Course; and
- **Correspondence from Hunter Wylie** related to a trail length summary and the District's balance as reported by the Local Government Investment Pool.

ATTACHMENTS

- 1. Correspondence and attachment from Habitat for Humanity
- 2. Correspondence from Bob Travers and Lessie Dale on behalf of Newberg Early Bird Rotary Club
- 3. Correspondence and attachments from Hunter Wylie



Letter of Support

From Shannon Selah <Shannon@newberghabitat.org>

Date Fri 5/16/2025 1:13 PM

To Shannon Selah <Shannon@newberghabitat.org>

1 attachment (20 KB)

Letter of Support - CET Funds - 1201 E 5th St.docx;

Hello!

I am reaching out because our organization has applied for CET funds available through the City of Newberg for affordable housing, and we would like to obtain a letter of support from you, whether individually or on behalf of your organization. A template to use is attached for your convenience or you may write your own. We will send letters of support to the Newberg City Council **by May 23rd** for their decision-making process and vote on who should be awarded the available funds during their June council meeting.

If awarded, we will use the CET funds for construction costs at our next build site, 1201 E. Fifth St., Newberg. This is an affordable housing project arranged as two one-level homes stacked on each other with four bedrooms, two baths, each. One of the homes will be designated for a veteran family and the bottom level will be designed to ADA accessibility standards.

Our homeownership program involves selecting a local family within 25-60% of Area Median Income (AMI) to purchase their home with the requirement that they volunteer at least 500 hours of sweat equity. The family will have a 30-year mortgage with a payment equal to 30% of their gross monthly income.

If you have any other questions about our homeownership program or the project, please feel free to reach out. I hope you will consider returning to me a letter of support **on or before May 23rd**.

Thank you for your consideration,

Shannon Selah she/her
Executive Director
Newberg Area Habitat for Humanity
503-537-9938



about:blank 1/1

City of Newberg City Council 414 E. First St. Newberg, OR 97132

[date], 2025

To the Newberg City Council:

On behalf of [organization], I am writing to express support for Newberg Area Habitat for Humanity as they seek funding for an housing project to develop much-needed affordable homes at 1201 E. Fifth St., in Newberg.

I have been [job title] for [XX] years and in that time, I have heard about the affordable housing crisis and believe that this project will have a positive impact on the local Newberg community in the following ways:

- The two homes to be built will be four-bedroom stacked homes sold at a price affordable to the homebuyers (30% of their gross monthly income);
- Habitat homebuyers selected for the homeownership program are required to have an income within 25-60% of Area Median Income and a tie to the local community for at least one year prior to application;
- One of the units will be dedicated to a military veteran family, called a Veterans Build;
- The bottom unit is being designed within ADA guidelines for accessibility by physically disabled persons;
- Habitat build projects are built by:
 - Volunteers,
 - o Homebuyers, who are required to complete 500 hours of sweat equity,
 - Supervisory staff,
 - Select local vendors, and,
 - Therefore, providing opportunity for community-building in the process of providing needed affordable housing.

I hope you will consider supporting this affordable housing project by awarding Construction Excise Tax (CET) funds to Newberg Area Habitat. The dollars will help immensely to keep this project moving forward.

Sincerely,

[Name]
[Job Title]
[Organization]
[Street Address]
[City, State Zip]

ATTACHMENT 2



RE: Fw: Golf Tourney sponsorship

From bob@mossbarn.com <bob@mossbarn.com>

Date Mon 5/19/2025 1:05 PM

To Clay Downing <cdowning@cprdnewberg.org>

Clay:

Subject: Sponsorship and Future Collaboration

Hi Clay,

Thanks for sharing what Lessie sent you. She mentioned reaching out to you via email regarding a sponsorship opportunity.

Looking ahead, I'm considering the possibility of partnering with CPRD for next year's tournament, potentially as a "Title Sponsor" for this annual event. However, as with CPRD, any initiative of this scale would need approval from our club's board.

As part of the ad-hoc committee for this Rotary Club, and a charter member with over twenty years in this club, I've been involved in organizing numerous events and fundraisers, all of which have benefited from CPRD's support. From access to Memorial Park for Oktoberfest and Summerfests to the provision of stages, tables, chairs, and other resources, CPRD has always played a key role in helping us bring these gatherings to life. Given that I spearheaded this fundraiser, the board has allowed me some flexibility in managing the event.

I appreciate your time and look forward to exploring opportunities for collaboration. Let me know your thoughts!

Respectfully,

Bob Travers Co-Chair - Golf Committee Rotary Club of Newberg Early Birds bob@mossbarn.com 503.550.4325 (Cell)

----Original Message----

From: "Clay Downing" <cdowning@cprdnewberg.org>

Sent: Monday, May 19, 2025 12:21pm

To: "bob@mossbarn.com" <bob@mossbarn.com>

Subject: Fw: Golf Tourney sponsorship

FYI

--

Clay Downing, AICP | Superintendent Chehalem Park & Recreation District 125 S. Elliott Road

about blank

Newberg, OR 97132 971.281.1444 | cprdnewberg.org

From: Lessie Dale <lessie@sportsmanairpark.com>

Sent: Monday, May 19, 2025 12:16:00 PM

To: Clay Downing <cdowning@cprdnewberg.org>

Subject: Golf Tourney sponsorship

Hi Clay – When I called you last Thursday to talk about CPRD sponsoring a Hole-in-One prize in the club's upcoming golf event, you told me it would have to be presented to the CPRD board for approval. So I talked to Bob Travers to see if he could be there and he said he was planning on it. So you should know that the two available holes are #13 and #5 – your choice – and the cost is \$750, which includes a team of four.

Bob was also thrilled to learn that you might be able to donate some items for the associated raffle!

We're looking forward to the board's positive response!

Lessie Dale, Secretary Rotary Club of Newberg Early Birds

(PS – The club board has approved your application and you'll be hearing from your mentors, Gary Stewart and Doug Caffall, in the near future; they'll set up a lunch meeting with you sometime soon!)

about:blank 2/2



ATTACHMENT 3

CPRD Trail length summary.xlsx

From hwylie@stpaultel.com <hwylie@stpaultel.com>

Date Sun 5/18/2025 8:35 PM

To Clay Downing <cdowning@cprdnewberg.org>

2 attachments (142 KB)

CPRD Trail length summary.xlsx; Investment Fund 12-31-2024.xlsx;

Clay,

Thanks for meeting with me. Here is the last trail summary I did. It includes everything proposed for Crystal Riley including bikes, pedestrians and horses. The Crystal Riley detail spreadsheet is attached.

I've sent you separately a company name for field tiling in the area if Ewing Young or similar site needs to be address drainage.

There is also the most recent quarter ending (3/31/2925) balance for the district's Local Government Investment Pool balance.. Unfortunately, the accountants have never reported this balance in their audited financials for the fiscal years ending 6/30/20XX. The balances represent SDC and general fund unreported accumulations. Please include the investment pool graph and data in the board packet.

Have these balances been reflected in this year's budget?

Thanks for your time and consideration.

Hunter Wylie

about:blank 1/1

| Trail Name | Length Miles | |
|--|--------------|--------|
| Chehalem Glenn | 3.83 | |
| Gottman Loop | 1.6 | |
| Mansfield Loop | 1.18 | |
| Werth Loop | 0.97 | |
| Ewing Young | 1 | |
| Schad Park | 0.94 | |
| Central Downtown | 4.5 | 3.72 ? |
| George Fox | 0.23 | |
| Carnegie | 0.46 | |
| Herbert Hoover | 0.32 | |
| Edwards | 0.77 | |
| Tchatompo | 0.69 | |
| Wynooski | 1.25 | |
| Crabtree | 0.19 | |
| Total | 17.93 | |
| Crystal Riley -bike, pedestrian, horse | 12.4 | |
| (See sheet 2) | | |
| Total | 30.33 | |

| Original Trail | Original Beg Termini | Original End Termini | New Trail Number | New Beg Termini | New End Termini | Trail Name | Managed Use | Length (ft) | 3D Length (ft) | Map Distance | Туре | Tread Surface |
|-------------------|--|--|---------------------|----------------------------|----------------------------|------------|-------------|-------------|----------------|-----------------|----------------------------------|--------------------|
| Number 1 | Troil #1.4 | Troil #2 ICT | 1 | Trail #21 JCT | Troil #2 ICT | N/A | Dodostrian | 1436.918136 | 1450.492625 | (mi) | Ctandard | Dirt |
| 1 | Trail #14 | Trail #2 JCT Trail #3 | 1 | Trail #22 | Trail #2 JCT Trail #3 | N/A | Pedestrian | 1436.918136 | 1450.492625 | 0.27 | Standard Terra | Dirt |
| 2 | Trail #1 JCT | | 2 | Trail #1 JCT | | N/A | Pedestrian | 139.0798471 | 139.8250249 | 0.03 | Trail Standard | Natural |
| | Trail #3 | | | Trail #3 | | | | | | | Terra Trail | Surface |
| 3 | Trail #1 JCT Trail #2 | Trail #4 JCT Trail #9 | 3 | Trail #1 JCT Trail #2 | Trail #4 JCT Trail #15 | N/A | Pedestrian | 628.0319815 | 638.8465983 | 0.12 | Standard Terra Trail | Dirt |
| 4 | Trail #3 JCT Trail #9 | Trail #5 JCT Trail #6 | 4 | Trail #3 JCT Trail #15 | Trail #5 JCT Trail #16 | N/A | Pedestrian | 997.6770406 | 1001.049201 | 0.19 | Standard Terra Trail | Dirt |
| 4 | Trail #3 JCT Trail #9 | Trail #5 JCT Trail #6 | 5 | Trail #4 JCT Trail #16 | Trail #7 JCT Trail #8 | N/A | Pedestrian | 230.9225426 | 231.2410873 | 0.04 | Standard Terra | Dirt |
| 5 | Trail #4 JCT Trail #6 | Trail #13 JCT Trail #14 | 7 | Trail #5 JCT Trail #8 | Trail #20 JCT Trail #21 | N/A | Pedestrian | 235.120763 | 238.404282 | 0.04 | Trail Standard Terra | Dirt |
| 6 | Trail #4 JCT Trail #5 | Trail #7 JCT Trail #12 JCT Trail #16 | 8 | Trail #5 JCT Trail #7 | Trail #9 JCT Trail #17 | N/A | Pedestrian | 62.28820247 | 64.57480021 | 0.01 | Trail Standard Terra Trail | Dirt |
| 6 | Trail #4 JCT Trail #5 | Trail #7 JCT Trail #12 JCT Trail #16 | 9 | Trail #8 JCT Trail #17 | Trail #18 JCT Trail #19 | N/A | Pedestrian | 520.8188305 | 522.7267263 | 0.10 | Standard Terra Trail | Dirt |
| 7 | Trail #6 JCT Trail #12 JCT | Trail #8 | 10 | Trail #11 JCT Trail #37 | Trail #14 | N/A | Pedestrian | 3667.87366 | 3683.486811 | 0.69 | Standard Terra Trail | Dirt |
| 7 | Trail #6 JCT Trail #12 JCT Trail #16 | Trail #8 | 11 | Trail #12 JCT Trail #17 | Trail #10 JCT Trail #37 | N/A | Pedestrian | 247.667605 | 249.4712162 | 0.05 | Standard Terra Trail | Dirt |
| 7 | Trail #6 JCT Trail #12 JCT Trail #16 | Trail #8 | 12 | Trail #18 JCT Trail #25 | Trail #11 JCT Trail #17 | N/A | Pedestrian | 79.41838928 | 86.62470039 | 0.02 | Standard Terra Trail | Dirt |
| 8 | Trail #7 | Trail #9 JCT Trail #10 | 14 | Trail #10 | Trail #15 JCT Trail #16 | N/A | Pedestrian | 770.3059531 | 776.726613 | 0.15 | Standard Terra Trail | Dirt |
| 9 | Trail #8 JCT Trail #10 | Trail #3 JCT Trail #4 | 15 | Trail #14 JCT Trail #16 | Trail #3 JCT Trail #4 | N/A | Pedestrian | 265.8232065 | 269.1666436 | 0.05 | Standard Terra Trail | Dirt |
| 10 | Trail #8 JCT Trail #9 | Trail #4 | 16 | Trail #14 JCT Trail #15 | Trail #4 JCT Trail #5 | N/A | Pedestrian | 655.9732573 | 665.9536128 | 0.12 | Standard Terra Trail | Natural Surface |
| 11 | Trail #6 | Trail #7 | 17 | Trail #8 JCT Trail #9 | Trail #11 JCT Trail #12 | N/A | Pedestrian | 559.8986685 | 564.0739183 | 0.11 | Standard Terra Trail | Dirt |
| 11 | Trail #6 | Trail #7 | 18 | Trail #12 JCT Trail #25 | Trail #9 JCT Trail #19 | N/A | Pedestrian | 12.80867274 | 12.99121008 | 0.00 | Standard Terra Trail | Dirt |
| 12 | Trail #6 JCT Trail #7 JCT Trail #16 | Trail #13 JCT Trail #15 | 19 | Trail #18 JCT Trail #9 | Trail #20 JCT Trail #24 | N/A | Pedestrian | 320.8899018 | 321.8700318 | 0.06 | Standard Terra Trail | Natural Surface |

| Original | Original Beg | Original End | New Trail | New Beg | New End | Trail Name | Managed Use | Length (ft) | 3D Length (ft) | Мар | Туре | Tread Surface |
|------------|------------------|---------------|-----------|---------------|---------------|------------|--------------|---------------|----------------|----------|-------------------|---------------|
| Trail | Termini | Termini | Number | Termini | Termini | | | | | Distance | | |
| Number | | | | | | | | | | (mi) | | |
| 13 | Trail #12 JCT | Trail #5 JCT | 20 | Trail #19 JCT | Trail #7 JCT | N/A | Pedestrian | 617.4944753 | 619.0879678 | 0.12 | Standard | Gravel |
| | Trail #15 | Trail #14 | | Trail #24 | Trail #21 | | | | | | Terra | |
| | | | | | | | | | | | Trail | |
| | Trail #5 JCT | Parrett | | Trail #7 JCT | Trail #1 JCT | | | | | | Standard | |
| 14 | Trail #13 | Mountain | 21 | Trail #20 | Trail #22 | N/A | Pedestrian | 186.5265533 | 187.365128 | 0.04 | Terra Trail | Gravel |
| | | Road | | | | | | | | | | |
| | Trail #5 JCT | Parrett | | Trail #1 JCT | Old Parrett | | | | | | Standard | |
| 14 | Trail #13 | Mountain | 22 | Trail #21 | Mountain | N/A | Pedestrian | 24.9301887 | 25.04488187 | 0.00 | Terra Trail | Gravel |
| | | Road | | | Road | | | | | | | |
| 15 | Parking Lot | Trail #12 JCT | 24 | Parking Lot | Trail #19 JCT | N/A | Pedestrian | 827.9351076 | 1094.01844 | 0.16 | Standard | Gravel |
| | | Trail #13 | | | Trail #20 | | | | | | Terra | |
| | | | | | | | | | | | Trail | |
| | Trail #6 JCT | Trail #17 JCT | | Trail #12 JCT | Trail #26 JCT | | | | | | Standard | |
| 16 | Trail #7 JCT | Trail #21 | 25 | Trail #18 | Trail #37 | N/A | Pedestrian | 502.0397773 | 504.0917586 | 0.10 | Terra Trail | Dirt |
| | Trail #12 | | | | | | | | | | | |
| | Trail #6 JCT | Trail #17 JCT | | Trail #25 JCT | Trail #27 JCT | | | | | | Standard | |
| 16 | Trail #7 JCT | Trail #21 | 26 | Trail #37 | Trail #35 | N/A | Pedestrian | 318.1535625 | 319.0493423 | 0.06 | Terra Trail | Dirt |
| | Trail #12 | | | | | | | | | | | |
| | Trail #6 JCT | Trail #17 JCT | | Trail #26 JCT | Trail #29 JCT | | | | | | Standard | |
| 16 | Trail #7 JCT | Trail #21 | 27 | Trail #35 | Trail #38 | N/A | Pedestrian | 182.60829 | 184.3596885 | 0.03 | Terra Trail | Dirt |
| | Trail #12 | | | | | | | | | | | |
| 17 | Trail #16 JCT | Trail #19 JCT | 29 | Trail #27 JCT | Trail #33 JCT | N/A | Pedestrian | 422.3220416 | 425.5018678 | 0.08 | Standard | Dirt |
| | Trail #21 | Trail #20 | | Trail #38 | Trail #34 | | | | | | Terra | |
| | | | | | | | | | | | Trail | |
| 18 | Parking Lot | Trail #19 JCT | 30 | Parking Lot | Trail #31 JCT | N/A | Pedestrian | 307.8304113 | 308.3062928 | 0.06 | Standard | Dirt |
| | | Trail #26 | | | Trail #40 | | | | | | Terra | |
| | | | | | | ļ., ļ | | | | | Trail | |
| 19 | Trail #18 JCT | Trail #17 JCT | 31 | Trail #30 JCT | Trail #32 JCT | N/A | Pedestrian | 112.510212 | 112.6306776 | 0.02 | Standard | Dirt |
| | Trail #26 | Trail #20 | | Trail #40 | Trail #38 | | | | | | Terra | |
| | | | | | | | | | | | Trail | |
| 19 | Trail #18 JCT | Trail #17 JCT | 32 | Trail #31 JCT | Trail #33 JCT | N/A | Pedestrian | 63.43294712 | 63.66256423 | 0.01 | Standard | Dirt |
| | Trail #26 | Trail #20 | | Trail #38 | Trail #39 | | | | | | Terra | |
| 40 | T :1 !! 4 0 ! CT | T :1 !!47 LCT | 22 | T :1 #22 FCT | T :1 #20 IST | 21/2 | | 064 3630566 | 0.05 72.42202 | 0.16 | Trail | B' 1 |
| 19 | Trail #18 JCT | Trail #17 JCT | 33 | Trail #32 JCT | Trail #29 JCT | N/A | Pedestrian | 861.3630566 | 865.7243282 | 0.16 | Standard | Dirt |
| | Trail #26 | Trail #20 | | Trail #39 | Trail #34 | | | | | | Terra | |
| 20 | Trail #17 JCT | Trail #21 ICT | 34 | Trail #29 JCT | Troil #2F ICT | N/A | Dodostrian | 618.1727938 | 624.7936208 | 0.12 | Trail | Diet |
| 20 | | Trail #21 JCT | 34 | | Trail #35 JCT | N/A | Pedestrian | 018.1727938 | 624.7936208 | 0.12 | Standard | Dirt |
| | Trail #19 | Trail #22 | | Trail #33 | Trail #36 | | | | | | Terra | |
| 21 | Trail #20 JCT | Trail #16 JCT | 35 | Trail #34 JCT | Trail #26 JCT | N/A | Pedestrian | 1670.775713 | 1684.927721 | 0.32 | Trail Standard | Dirt |
| 21 | Trail #22 | Trail #17 | 33 | Trail #36 | | N/A | reuestrian | 10/0.//3/13 | 1004.927721 | 0.32 | 1 | DIIL |
| | 11'dii #22 | Irali#1/ | | ITall #30 | Trail #27 | | | | | | Terra | |
| 22 | Trail #20 JCT | | 36 | Trail #34 JCT | | N/A | Pedestrian | 1071.162375 | 1082.499853 | 0.20 | Trail Standard | Dirt |
| ~ ~ | Trail #21 | | 30 | Trail #35 | | | i edestriari | 10/1.1023/3 | 1002.433033 | 0.20 | Terra | Dill |
| | 11011#21 | | | 11 all #33 | | | | | | | Trail | |
| 23 | Trail #16 | Trail #7 | 37 | Trail #25 JCT | Trail #10 JCT | N/A | Bicycle | 763.2844758 | 775.1043883 | 0.14 | Standard | Dirt |
| 23 | 11011 #10 | ''''' | " | Trail #26 | Trail #11 | | Dicycle | , 03.2044, 30 | , , 5.10-3003 | 0.14 | Terra | Dire |
| | | | | 11411 #20 | 11011 #11 | | | | | | Trail | |
| 24 | Trail #17 | Trail #19 | 38 | Trail #27 JCT | Trail #31 JCT | N/A | Bicycle | 1320.671565 | 1345.370152 | 0.25 | Standard | Dirt |
| | | | | Trail #29 | Trail #32 | ''' | 2.0,0.0 | | -0.0.0.0102 | 0.20 | Terra | |
| | | | | 1 | 11011 #32 | | | | | | Trail | |

| Original Trail | Original Beg Termini | Original End Termini | New Trail Number | New Beg Termini | New End Termini | Trail Name | Managed Use | Length (ft) | 3D Length (ft) | Map | Туре | Tread Surface |
|-------------------|-------------------------|-------------------------|---------------------|----------------------|--------------------|-------------------|-------------|-------------|----------------|------------------|----------------|---------------|
| Traii Number | rermini | Termini | Number | rermini | Termini | | | | | Distance (mi) | | |
| Number | | Trail #26 JCT | | Trail #32 JCT | Trail #42 JCT | | | | | | Standard | |
| | | Trail #27 | | Trail #33 | Trail #44 JCT | | | | | | Terra Trail | |
| 25 | Trail #19 | | 39 | | Trail #45 | N/A | Bicycle | 1826.635736 | 1840.928721 | 0.35 | | Dirt |
| | | | | | | | | | | | | |
| | Trail #18 JCT | Parrett | | Trail #30 JCT | Trail #42 JCT | | | | | | Standard | |
| 26 | Trail #19 | Mountain | 40 | Trail #31 | Trail #46 | N/A | Pedestrian | 133.22213 | 136.2884395 | 0.03 | Terra Trail | Dirt |
| Original | Original Beg | Road Original End | New Trail | New Beg | New End | Trail Name | Managed Use | Length (ft) | 3D Length (ft) | Map | Туре | Tread Surface |
| Trail | Termini | Termini | Number | Termini | Termini | | Ü | | | Distance | " | |
| Number | | | | | | - | | | | (mi) | . | |
| 26 | Trail #18 JCT | Parrett | | Old Parrett Mountain | Trail #43 JCT | | Dada data | 22 20022402 | 22 22252040 | 0.00 | Standard | Dist |
| 26 | Trail #19 | Mountain | 41 | Road | Trail #46 | N/A | Pedestrian | 23.20933183 | 23.32263818 | 0.00 | Terra Trail | Dirt |
| | Trail #18 JCT | Road Parrett | | Trail #40 JCT | Trail #39 JCT | + | | | | | Standard | |
| | Trail #19 | Mountain | | Trail #46 | Trail #44 JCT | | | | | | Terra Trail | |
| 26 | 11011#13 | Road | 42 | 111411 #40 | Trail #45 | N/A | Pedestrian | 1259.797968 | 1267.011622 | 0.24 | Terra rran | Dirt |
| | | Noad | | | 11411#45 | | | | | | | |
| | Trail #18 JCT | Parrett | | Trail #41 JCT | Trail #44 JCT | | | | | | Standard | |
| 26 | Trail #19 | Mountain | 43 | Trail #46 | Trail #45 | N/A | Pedestrian | 294.3469556 | 295.9903736 | 0.06 | Terra Trail | Dirt |
| | | Road | | 1 | | | | | | | | |
| | Trail #18 JCT | Parrett | | Trail #43 JCT | Trail #39 JCT | | | | | | Standard | |
| | Trail #19 | Mountain | | Trail #45 | Trail #42 JCT | | | | | | Terra Trail | |
| 26 | | Road | 44 | | Trail #45 | N/A | Pedestrian | 433.8588559 | 437.7465463 | 0.08 | | Dirt |
| | | | | | | | | | | | | |
| | | Trail #25 JCT | | Trail #43 JCT | Trail #39 JCT | | | | | | Standard | |
| | | Trail #26 | | Trail #44 | Trail #42 JCT | | | | | | Terra Trail | |
| 27 | Trail #26 | | 45 | | Trail #44 | N/A | Bicycle | 669.8873592 | 676.2679255 | 0.13 | | Dirt |
| | | | | | | | | | | | | |
| 28 | Trail #26 | Trail #26 | 46 | Trail #41 JCT | Trail #40 JCT | N/A | Pedestrian | 1396.002627 | 1402.37137 | 0.26 | Standard | Grass |
| | | | | Trail #43 | Trail #42 | | | | | | Terra | |
| | | | | | | | | | | | Trail | |
| 29 | Trail #74 | Trail #74 | 47 | Trail #49 JCT | Trail #48 JCT | | Pedestrian | 712.8696341 | 713.3784402 | 0.14 | Standard | Grass |
| | | | | Trail #59 | Trail #54 | Field | | | | | Terra | |
| 20 | Tue:1 #74 | Tue:1 #74 | 40 | Tue:l #47 ICT | Troil #EO ICT | Loop | Dadaatuian | 405 0070724 | 105 0714120 | 0.04 | Trail | Cross |
| 29 | Trail #74 | Trail #74 | 48 | Trail #47 JCT | Trail #50 JCT | | Pedestrian | 195.8078724 | 195.9714129 | 0.04 | Standard | Grass |
| | | | | Trail #54 | Trail #58 | Field | | | | | Terra Trail | |
| 29 | Trail #74 | Trail #74 | 49 | Trail #53 JCT | Trail #47 JCT | Loop Burt's 80 | Pedestrian | 477.4931324 | 478.1636679 | 0.09 | Standard | Grass |
| | | """" | " | Trail #108 | Trail #59 | Field | . 555561611 | | | | Terra | 2.400 |
| | | | | 1.3 | | Loop | | | | | Trail | |
| 29 | Trail #74 | Trail #74 | 50 | Trail #48 JCT | Trail #51 JCT | | Pedestrian | 444.3520024 | 444.6868061 | 0.08 | Standard | Grass |
| | | | | Trail #58 | Trail #58 | Field | | | | | Terra | |
| | | | | | | Loop | | | | | Trail | |
| 29 | Trail #74 | Trail #74 | 51 | Trail #50 JCT | Trail #52 JCT | | Pedestrian | 598.8210297 | 599.1365194 | 0.11 | Standard | Grass |
| | | | | Trail #58 | Trail #56 | Field | | | | | Terra | |
| | | | | | | Loop | | | | | Trail | |

| Original Trail | Original Beg Termini | Original End Termini | New Trail Number | New Beg Termini | New End Termini | Trail Name | Managed Use | Length (ft) | 3D Length (ft) | Map Distance | Туре | Tread Surface |
|-------------------|-------------------------|-------------------------|---------------------|--------------------|--------------------|----------------------|-------------|--------------|----------------|-----------------|-------------------|-----------------|
| Number 29 | Trail #74 | Trail #74 | 52 | Trail #51 JCT | Trail #53 JCT | Burt's 80 | Pedestrian | 562.9391773 | 563.3092693 | (mi) 0.11 | Standard | Grass |
| | | 1 | | Trail #56 | Trail #57 | Field | | | | | Terra | |
| | | | | | | Loop | | | | | Trail | |
| 29 | Trail #74 | Trail #74 | 53 | Trail #52 JCT | Trail #49 JCT | Burt's 80 | Pedestrian | 5664.887119 | 5674.734022 | 1.07 | Standard | Grass |
| | | | | Trail #57 | Trail #108 | Field | | | | | Terra | |
| | | | | Trail #47 JCT | | Loop Donald T. | | | | | Trail Standard | Natural Surface |
| | | | | Trail #58 | | Everest | | | | | Terra Trail | Natural Surface |
| 30 | Trail #29 | Trail #31 | 54 | 11411 #36 | Trail #55 | Family | Horse | 1715.922599 | 1729.207818 | 0.32 | Terra rran | |
| | | | | | | Heritage | | | | | | |
| | | | | | | Trail | | | | | | |
| | | | | | Trail #56 JCT | Dodild T. | | | | | Standard | |
| | _ ,,,,,,, | | | - 11.115.4 | Trail #57 | Everest | | 4.57.5004045 | 1.50.555555 | | Terra Trail | 5 |
| 31 | Trail #30 | Trail #29 | 55 | Trail #54 | | Family | Horse | 167.6021245 | 168.6668555 | 0.03 | | Dirt |
| | | | | | | Heritage | | | | | | |
| 31 | Trail #30 | Trail #29 | 56 | Trail #55 JCT | Trail #51 JCT | Trail N/A | Horse | 141.847108 | 142.7367991 | 0.03 | Standard | Dirt |
| 31 | 114111130 | 114111123 | | Trail #57 | Trail #52 | "," | 110130 | 141.047 100 | 142.7307331 | 0.03 | Terra | Biit |
| | | | | | 15 | | | | | | Trail | |
| | | | | Trail #55 JCT | Trail #52 JCT | Donald T. | | | | | Standard | |
| | | | | Trail #56 | Trail #53 | Everest | | | | | Terra Trail | |
| 32 | Trail #31 | Trail #29 | 57 | | | Family | Horse | 487.3842831 | 490.0095735 | 0.09 | | Dirt |
| | | | | | | Heritage | | | | | | |
| 33 | Trail #29 | Trail #29 | 58 | Trail #50 JCT | Trail #48 JCT | Trail Linda Vista | Pedestrian | 654.0381952 | 657.4660644 | 0.12 | Standard | Natural |
| 33 | 11011#29 | 11411#29 |] 36 | Trail #51 | Trail #50 | Liliua vista | reuestrian | 054.0581952 | 037.4000044 | 0.12 | Terra | Surface |
| | | | | 11411 #31 | 11411 #30 | | | | | | Trail | Jarrace |
| 34 | Trail #29 | Trail #74 | 59 | Trail #47 JCT | Trail #107 | N/A | Horse | 464.5162985 | 475.5237808 | 0.09 | Standard | Dirt |
| | | | | Trail #49 | JCT | 1 | | | | | Terra | |
| | | | | | Trail #108 | . | | | | | Trail | |
| 35 | Trail #36 JCT | Trail #59 JCT | 60 | Trail #89 JCT | Trail #61 JCT | N/A | Pedestrian | 67.55707111 | 67.82643082 | 0.01 | Standard | Dirt |
| | Trail #74 | Trail #68 | | Trail #100 | Trail #87 | 1 | | | | | Terra | |
| 35 | Trail #36 JCT | Trail #59 JCT | 61 | Trail #60 JCT | Trail #63 JCT | N/A | Pedestrian | 115.0230418 | 119.5225736 | 0.02 | Trail Standard | Dirt |
| 33 | Trail #74 | Trail #68 | | Trail #87 | Trail #107 | "," | reaestrian | 113.0230410 | 113.3223730 | 0.02 | Terra | Biit |
| | 11.011.117 | 1 | | 114111107 | 1141111207 | | | | | | Trail | |
| 36 | Trail #35 JCT | Trail #37 JCT | 62 | Trail #65 JCT | Trail #63 JCT | Forest | Pedestrian | 670.9519936 | 674.8922621 | 0.13 | Standard | Dirt |
| | Trail #74 | Trail #55 | | Trail #82 | Trail #86 | Lower | | | | | Terra | |
| | | | | | | Loop | | | | | Trail | |
| 36 | Trail #35 JCT | Trail #37 JCT | 63 | Trail #62 JCT | Trail #61 JCT | Forest | Pedestrian | 525.9660245 | 528.4458864 | 0.10 | Standard | Dirt |
| | Trail #74 | Trail #55 | | Trail #86 | Trail #107 | Lower | | | | | Terra | |
| 37 | Trail #36 JCT | Trail #39 JCT | 64 | Trail #62 JCT | Trail #65 JCT | Loop Forest | Pedestrian | 293.4350095 | 297.8586091 | 0.06 | Trail Standard | Dirt |
| 3, | Trail #55 | Trail #54 | | Trail #83 | Trail #82 | Lower | . cacstrian | 255. 1550055 | 257.0500051 | 0.00 | Terra | Dir. |
| | | | | | | Loop | | | | | Trail | |
| 39 | Trail #37 JCT | Trail #40 JCT | 65 | Trail #64 JCT | Trail #66 JCT | Curtis' | Pedestrian | 2741.62646 | 3112.710614 | 0.52 | Standard | Dirt |
| | Trail #54 | Trail #50 | | Trail #82 | Trail #77 | Lower | | | | | Terra | |
| | T 11 1100 : 5T | - | | T 11 11 0 T 1 2 T | — | Loop | | 500 4550-15 | 1000000000 | | Trail | |
| 40 | Trail #39 JCT | Trail #41 JCT | 66 | Trail #65 JCT | Trail #67 JCT | N/A | Pedestrian | 633.1563512 | 636.8885678 | 0.12 | Standard | Dirt |
| | Trail #50 | Trail #73 | | Trail #77 | Trail #73 | | | | | | Terra | |
| | | | | 1 | | | | | | | Trail | |

| Original | Original Beg | Original End | | New Beg | New End | Trail Name | Managed Use | Length (ft) | 3D Length (ft) | Мар | Туре | Tread Surface |
|--------------|--------------------|----------------|------------|---------------|----------------|--------------|--------------|-------------|----------------|--------------|-------------------|----------------|
| Trail | Termini | Termini | Number | Termini | Termini | | | | | Distance | | |
| Number 10 | T:! #20 ICT | T: 1 !/44 ICT | 67 | Total MCC ICT | T :1 #CO 1CT | N1/0 | De de atrico | 407.260444 | 100 5050444 | (mi) | Chanaland | D:-t |
| 40 | Trail #39 JCT | Trail #41 JCT | 67 | Trail #66 JCT | Trail #68 JCT | N/A | Pedestrian | 197.360114 | 199.5058411 | 0.04 | Standard | Dirt |
| | Trail #50 | Trail #73 | | Trail #73 | Trail #106 | | | | | | Terra | |
| 41 | Trail #40 JCT | Trail #42 JCT | 68 | Trail #67 JCT | Trail #69 JCT | N/A | Pedestrian | 712.6430381 | 718.5165234 | 0.13 | Trail Standard | Dirt |
| 71 | Trail #73 | Trail #45 | | Trail #106 | Trail #72 | 13/7 | redestrian | 712.0430301 | 710.5105254 | 0.13 | Terra | Dirt |
| | 11411#75 | 11411 #45 | | 11411#100 | 11011#72 | | | | | | Trail | |
| 42 | Trail #41 JCT | Trail #43 JCT | 69 | Trail #68 JCT | Trail #70 JCT | N/A | Pedestrian | 377.9016741 | 387.2287461 | 0.07 | Standard | Dirt |
| | Trail #45 | Trail #71 | | Trail #72 | Trail #103 | , | | | | | Terra | |
| | | | | | | | | | | | Trail | |
| 43 | Trail #42 JCT | Trail #44 JCT | 70 | Trail #69 JCT | Trail #71 JCT | N/A | Pedestrian | 925.021828 | 927.1581812 | 0.18 | Standard | Dirt |
| | Trail #71 | Trail #47 | | Trail #103 | Trail #74 | | | | | | Terra | |
| | | | | | | | | | | | Trail | |
| 44 | Trail #43 JCT | Trail #45 JCT | 71 | Trail #70 JCT | Trail #72 JCT | N/A | Pedestrian | 133.3878685 | 523.0746702 | 0.03 | Standard | Dirt |
| | Trail #47 | Trail #73 | | Trail #74 | Trail #106 | | | | | | Terra | |
| | | | | <u> </u> | | | | | | | Trail | |
| 45 | Trail #44 JCT | Trail #41 JCT | 72 | Trail #71 JCT | Trail #68 JCT | Confession | Pedestrian | 752.9342892 | 756.4874605 | 0.14 | Standard | Dirt |
| | Trail #73 | Trail #42 | | Trail #106 | Trail #69 | Trail | | | | | Terra | |
| | | T: 1 #47 ICT | | To it ucc let | T: 1 1/7.4 ICT | | | | | | Trail | |
| 46 | Trail #40 | Trail #47 JCT | 73 | Trail #66 JCT | Trail #74 JCT | N/A | Pedestrian | 113.4756297 | 114.5378468 | 0.02 | Standard | Dirt |
| 40 | 11411 #40 | Trail #48 | /3 | Trail #67 | Trail #75 | IN/A | redestrian | 113.4730297 | 114.5376408 | 0.02 | Terra | Dirt |
| 47 | Trail #46 JCT | Trail #43 JCT | 74 | Trail #73 JCT | Trail #70 JCT | N/A | Pedestrian | 112.8869086 | 297.3110331 | 0.02 | Trail Standard | Dirt |
| 77 | Trail #48 | Trail #44 | '- | Trail #75 | Trail #71 | 19/5 | redestrian | 112.0003000 | 237.3110331 | 0.02 | Terra | Dirt |
| | 11411 #40 | 11011 #44 | | 11011 #75 | 11011 #71 | | | | | | Trail | |
| | Trail #46 JCT | Trail #49 JCT | | Trail #73 JCT | Trail #76 JCT | | | | | | Standard | |
| 48 | Trail #47 | Trail #65 | 75 | Trail #74 | Trail #95 | N/A | Pedestrian | 441.7553252 | 453.6172547 | 0.08 | Terra | Dirt |
| | | 1 | | | 1 | | | | | | Trail | |
| 49 | Trail #48 JCT | Trail #50 JCT | 76 | Trail #75 JCT | Trail #77 JCT | N/A | Pedestrian | 126.3890893 | 127.7509928 | 0.02 | Standard | Dirt |
| | Trail #65 | Trail #51 | | Trail #95 | Trail #78 | | | | | | Terra | |
| | | | | | | | | | | | Trail | |
| | Trail #49 JCT | Trail #39 JCT | | Trail #76 JCT | Trail #65 JCT | | | | | | Standard | |
| 50 | Trail #50 | Trail #40 | 77 | Trail #78 | Trail #66 | N/A | Pedestrian | 100.6421805 | 104.8394964 | 0.02 | Terra Trail | Dirt |
| | | | | | | | | | | | | |
| 51 | Trail #49 JCT | Trail #52 | 78 | Trail #76 JCT | | Bobcat Trail | Pedestrian | 799.6346005 | 805.9134891 | 0.15 | Standard | Dirt |
| | Trail #50 | | | Trail #77 | Trail #93 | | | | | | Terra | |
| Out at a a l | Out at a all D a a | Outsin al Ford | Name Total | NaBaa | No Food | T | 84 | 1 | 20.1 | | Trail | To a d Confere |
| Original | Original Beg | Original End | | New Beg | New End | I raii Name | Managed Use | Length (ft) | 3D Length (ft) | Map | Туре | Tread Surface |
| Trail | Termini | Termini | Number | Termini | Termini | | | | | Distance | | |
| Number 51 | Trail #49 JCT | Trail #52 | 79 | Trail #78 JCT | Trail #80 | Bobcat Trail | Pedestrian | 55.77994134 | 63.93145778 | (mi) 0.01 | Standard | Dirt |
| 31 | Trail #50 | 11411#32 | '3 | Trail #93 | 11411 #00 | Bobcat Hall | Cucstrian | 33.77334134 | 03.33143770 | 0.01 | Terra | Dirt |
| | 11411#30 | | | 11411 #35 | | | | | | | Trail | |
| | | Trail #53 JCT | | 1 | Trail #81 JCT | The Bottom | | | | | Standard | |
| | | Trail #54 JCT | | | Trail #82 JCT | | | | | | Terra Trail | |
| 52 | Trail #51 | Trail #60 | 80 | Trail #79 | Trail #90 | | Pedestrian | 1349.581155 | 1363.053879 | 0.26 | | Dirt |
| | | | | | 1 | | | | | | | |
| | | | | | | | | | | | | |
| | Trail #52 JCT | Trail #59 JCT | | Trail #80 JCT | Trail #88 JCT | 1 | | | | | Standard | |
| 53 | Trail #54 JCT | Trail #67 | 81 | Trail #82 JCT | Trail #98 | BA Way | Pedestrian | 132.1670172 | 133.3692034 | 0.03 | Terra Trail | Dirt |
| | Trail #60 | | | Trail #90 | | | | | | | | |

| Original | Original Beg | Original End | New Trail | New Beg | New End | Trail Name | Managed Use | Length (ft) | 3D Length (ft) | Map | Туре | Tread Surface |
|----------|-------------------|----------------|-----------|------------------|-------------------|--------------|-------------|---------------|----------------|----------|-------------------|-----------------|
| rail | Termini | Termini | Number | Termini | Termini | | | | | Distance | | |
| ımber | Trail #52 JCT | Trail #37 JCT | | Trail #80 JCT | Trail #64 JCT | Parret's | | | | (mi) | Standard | |
| 54 | Trail #53 JCT | Trail #39 | 82 | Trail #81 JCT | Trail #65 | Upper Loop | Pedestrian | 388.8556434 | 403.9857128 | 0.07 | Terra Trail | Dirt |
| 34 | Trail #60 | 11411#39 | 02 | Trail #90 | 11411#03 | Opper Loop | T cucstrian | 300.0330 13 1 | 103.3037 120 | 0.07 | Terra rran | 5 |
| 55 | Trail #36 JCT | Trail #56 | 83 | Trail #62 JCT | Trail #84 JCT | Kimball | Pedestrian | 808.5671794 | 816.9494198 | 0.15 | Standard | Dirt |
| | Trail #37 | | | Trail #64 | Trail #85 | Creek | | | | | Terra | |
| | 1 | | | | | Trail | | | | | Trail | |
| 56 | Trail #59 | Trail #57 JCT | 84 | Trail #88 JCT | Trail #83 JCT | N/A | Pedestrian | 66.15449339 | 72.4542417 | 0.01 | Standard | Dirt |
| | | Trail #58 | | Trail #89 | Trail #85 | | | | | | Terra | |
| | | | | | | | | | | | Trail | |
| 56 | Trail #59 | Trail #57 JCT | 85 | Trail #83 JCT | Trail #86 JCT | N/A | Pedestrian | 196.9304456 | 198.4166415 | 0.04 | Standard | Dirt |
| | | Trail #58 | | Trail #84 | Trail #87 | | | | | | Terra | |
| | | | | | | | | | | | Trail | |
| 57 | Trail #56 JCT | Trail #36 | 86 | Trail #85 JCT | Trail #62 JCT | Forest | Pedestrian | 259.7326597 | 262.8412654 | 0.05 | Standard | Dirt |
| | Trail #58 | | | Trail #87 | Trail #63 | Upper | | | | | Terra | |
| | | | | | | Loop | | | | | Trail | |
| 58 | Trail #56 JCT | Trail #35 | 87 | Trail #85 JCT | Trail #60 JCT | Ed Casey's | Pedestrian | 357.8660639 | 358.5880346 | 0.07 | Standard | Dirt |
| | Trail #57 | | | Trail #86 | Trail #61 | Way | | | | | Terra | |
| | T :1 #25 ICT | T:1 #F2 ICT | 00 | T: 1 1104 1CT | T: I #04 ICT | Danila Field | Dada dada | 000 4424074 | 070 0042242 | 0.40 | Trail | D:t |
| 59 | Trail #35 JCT | Trail #53 JCT | 88 | Trail #81 JCT | Trail #84 JCT | | Pedestrian | 969.4434071 | 970.0043242 | 0.18 | Standard | Dirt |
| | Trail #68 | Trail #67 | | Trail #90 | Trail #89 | Loop | | | | | Terra | |
| 59 | Trail #35 JCT | Trail #53 JCT | 89 | Trail #84 JCT | Trail #60 JCT | Dani's Field | Podostrian | 585.805749 | 586.9364104 | 0.11 | Trail Standard | Dirt |
| 33 | Trail #68 | Trail #67 | 69 | Trail #88 | Trail #100 | | reuestrian | 363.603749 | 380.9304104 | 0.11 | Terra | Dirt |
| | 11411#00 | 11 all #07 | | 11 all #00 | 11/411 #100 | Loop | | | | | Trail | |
| | Trail #52 JCT | Trail #61 JCT | | Trail #80 JCT | Trail #91 JCT | | | | | | Standard | |
| 60 | Trail #53 JCT | Trail #62 | 90 | Trail #81 JCT | Trail #92 | Willard's | Pedestrian | 750.4582317 | 976.780153 | 0.14 | Terra Trail | Dirt |
| | Trail #54 | 11411 #02 | | Trail #82 | 11411 #32 | Way | | | | | Terra rraii | |
| 61 | Trail #60 JCT | Trail #66 JCT | 91 | Trail #90 JCT | Trail #97 JCT | N/A | Pedestrian | 104.2541519 | 104.5662354 | 0.02 | Standard | Dirt |
| | Trail #62 | Trail #67 | | Trail #92 | Trail #98 | ' | | | | | Terra | |
| | | | | | | | | | | | Trail | |
| 62 | Trail #60 JCT | Trail #63 JCT | 92 | Trail #90 JCT | Trail #93 JCT | Tomcat Trail | Pedestrian | 332.8593452 | 1054.333198 | 0.06 | Standard | Dirt |
| | Trail #61 | Trail #64 | | Trail #91 | Trail #94 | | | | | | Terra | |
| | | | | | | | | | | | Trail | |
| 63 | Trail #62 JCT | Trail #51 | 93 | Trail #92 JCT | Trail #78 JCT | N/A | Pedestrian | 159.2751392 | 161.7576766 | 0.03 | Standard | Dirt |
| | Trail #64 | | | Trail #94 | Trail #79 | | | | | | Terra | |
| | | | | | | | | | | | Trail | |
| 64 | Trail #62 JCT | Trail #66 JCT | 94 | Trail #92 JCT | Trail #95 JCT | N/A | Pedestrian | 232.5970703 | 434.632619 | 0.04 | Standard | Dirt |
| | Trail #63 | Trail #65 | | Trail #93 | Trail #96 | | | | | | Terra | |
| <u></u> | T :1 C A C T | T :1 !! 40 LOT | 0.5 | T :1 !! 0 A ! CT | T 11 11 75 10T | 0 11 1 | | 744 7227227 | 4544.002704 | 0.14 | Trail | 5 |
| 65 | Trail #64 JCT | Trail #48 JCT | 95 | Trail #94 JCT | Trail #75 JCT | Curtis' | Pedestrian | 744.7227327 | 1541.902794 | 0.14 | Standard | Dirt |
| | Trail #66 | Trail #49 | | Trail #96 | Trail #76 | Upper | | | | | Terra | |
| | Trail #64 JCT | Trail #61 JCT | | Trail #94 JCT | Trail #97 JCT | Loop | | | | | Trail Standard | |
| | Trail #65 | | | | | | | | | | | |
| 66 | | Trail #67 | 96 | Trail #95 | Trail #101 | N/A | Pedestrian | 227.1017693 | 415.9037859 | 0.04 | Terra Trail | Dirt |
| 00 | | | | | JCT Trail #102 | '*/^ | | | 1.25.3037033 | 0.04 | | 5 |
| | | | | | | | | | | | | |
| - | Trail #64 JCT | Trail #61 JCT | | Trail #96 JCT | Trail #91 JCT | | Dadashi. | 200 2742044 | 200 64445 | 2.25 | Standard | Natural Surface |
| 66 | Trail #65 | Trail #67 | 97 | Trail #101 JCT | Trail #98 | Loop | Pedestrian | 289.3743844 | 289.6441154 | 0.05 | Terra Trail | |
| | | | | Trail #102 | | | | | | | | |

| eni e61 JCT e66 e35 JCT e59 e35 JCT e59 ead Parking Lot | Trail #53 JCT Trail #59 Trailhead Parking Lot Trailhead Parking Lot | 98 99 100 | Termini Trail #91 JCT Trail #98 Trailhead Parking Lot Trail #99 JCT | Termini Trail #81 JCT Trail #88 Trail #100 JCT | Dani's Field Loop Dani's Field Loop | | 685.640143 14.67646957 | 688.364222 | Distance (mi) 0.13 | Standard Terra Trail | Natural Surface |
|--|---|--|--|--|--|--------------------|--|-------------|---|---|--------------------|
| 235 JCT 235 JCT 235 JCT 259 | Trail #59 Trailhead Parking Lot Trailhead Parking Lot | 99 | Trail #98 Trailhead Parking Lot | Trail #88 Trail #100 JCT | Loop Dani's Field | | | | 0.13 | Terra | |
| 235 JCT 235 JCT 235 JCT 259 | Trail #59 Trailhead Parking Lot Trailhead Parking Lot | 99 | Trail #98 Trailhead Parking Lot | Trail #88 Trail #100 JCT | Loop Dani's Field | | | | | Terra | |
| 35 JCT 59 35 JCT 59 | Trailhead Parking Lot Trailhead Parking Lot | | Trailhead Parking Lot | Trail #100 JCT | Dani's Field | Pedestrian | 14 67646057 | | | | Surface |
| 35 JCT 59 | Parking Lot Trailhead Parking Lot | | Parking Lot | JCT | | Pedestrian | 14.67646057 | | | Trail | • |
| 35 JCT 59 | Parking Lot Trailhead Parking Lot | | Parking Lot | JCT | | Pedestrian | 11/ 676/6057 | | | | |
| 35 JCT 59 | Trailhead Parking Lot | 100 | | | Loon | | 14.07040957 | 14.67646957 | 0.00 | Standard | Natural |
| :59 | Parking Lot | 100 | Trail #99 JCT | T!! #4.04 | Loop | | | | | Terra | Surface |
| :59 | Parking Lot | 100 | Trail #99 JCT | Trail #101 | | | | | | Trail | |
| | | | 1 | Trail #60 JCT | Dani's Field | Pedestrian | 841.9704159 | 844.4374758 | 0.16 | Standard | Natural |
| ead Parking Lot | T :1 #66 16T | | Trail #101 | Trail #89 | Loop | | | | | Terra | Surface |
| ead Parking Lot | | | T 11 1100 10T | T 11 110 C 1 CT | | | | | | Trail | |
| | Trail #66 JCT | | Trail #99 JCT | Trail #96 JCT | | | | | | Standard | |
| | Trail #70 | 101 | Trail #100 | Trail #97 JCT | Loop | Pedestrian | 1872.742744 | 2267.987871 | 0.35 | Terra Trail | Grass |
| | | 101 | | Trail #102 | | Pedestrian | 18/2./42/44 | 2267.987871 | 0.35 | | Grass |
| | | | | | | | | | | | |
| :66 JCT | Trail #71 JCT | | Trail #96 JCT | Trail #104 | | | | | | Standard | Natural Surface |
| :69 | Trail #72 | 102 | Trail #97 JCT | JCT | N/A | Pedestrian | 69.58844609 | 260.3123767 | 0.01 | Terra Trail | |
| | | | Trail #101 | Trail #105 | | | | | | | |
| 70 JCT | Trail #42 JCT | 103 | Trail #69 JCT | Trail #104 | N/A | Pedestrian | 36.84771587 | 218.1113119 | 0.01 | Standard | Dirt |
| :72 | Trail #43 | | Trail #70 | JCT | | | | | | Terra | |
| | | | | Trail #105 | | | | | | Trail | |
| :70 JCT | Trail #42 JCT | 104 | Trail #103 JCT | Trail #102 | Curtis Field | Pedestrian | 2320.928769 | 2320.928769 | 0.44 | Standard | Grass |
| 72 | Trail #43 | | Trail #105 | JCT | Loop | | | | | Terra | |
| | | | | Trail #105 | | | | | | Trail | |
| il #71 | | 105 | | | Curtis Field | Pedestrian | 2096.23087 | 2096.23087 | 0.40 | | Grass |
| | Trail #71 | | Trail #104 | | Loop | | | | | | |
| | | | | | | | | | | | |
| 44 JCT | 1 | 106 | | | N/A | Pedestrian | 43.29549345 | 390.6539859 | 0.01 | | Dirt |
| 45 | Trail #41 | | Trail #68 | Trail #72 | | | | | | | |
| PAT ICT | Tro:1 #20 | 107 | Troil #61 ICT | Tro:1 #50 107 | NI/A | Dadastrian | 107.026054 | 100 8262276 | 0.03 | | D:t |
| 35 JCT | Trall #29 | 10/ | | | N/A | Pedestrian | 107.936054 | 109.8362376 | 0.02 | | Dirt |
| 36 | | | iraii #63 | I rail #108 | | | | | | | ĺ |
| | Trail #20 | 100 | Trail #50 ICT | Trail #40 ICT | NI/A | Podostrian | EE0 0201772 | EE2 016E41 | 0.10 | | Dirt |
| DE ICT | 11 all #29 | 100 | | | I IN/A | reuestrian | 330.3301773 | 333.610341 | 0.10 | | DIIL |
| 35 JCT 36 | | | Lugii #10/ | Trall #53 | | 1 | 1 | | | ı ierra l | i |
| 170 172 11 #1 144 145 135 | JCT JCT JCT | JCT Trail #42 JCT Trail #43 71 Trail #70 JCT Trail #71 JCT Trail #40 JCT Trail #41 JCT Trail #29 JCT Trail #29 | JCT Trail #42 JCT 104 Trail #43 71 Trail #70 JCT 105 Trail #71 JCT Trail #40 JCT 106 Trail #41 JCT Trail #29 107 JCT Trail #29 108 | JCT Trail #42 JCT Trail #103 JCT Trail #105 71 Trail #70 JCT 105 Trail #102 JCT Trail #71 JCT Trail #40 JCT 106 Trail #67 JCT Trail #41 JCT Trail #41 Trail #68 JCT Trail #29 107 Trail #61 JCT Trail #63 JCT Trail #29 108 Trail #59 JCT | Trail #105 JCT | Trail #105 JCT | Trail #105 Curtis Field Pedestrian | Trail #105 | Trail #105 Curtis Field Loop Pedestrian 2320.928769 2320.928769 2320.928769 | Trail #105 Trail #105 Curtis Field Loop Pedestrian 2320.928769 2320.928769 0.44 | Trail #42 JCT |

| Original Trail Number | Original Beg Termini | Original End Termini | New Trail Number | Tread Width (in) | Clearing Height (in) | General (Visual) Class | Pedestrian Class | Horse Class | Bicycle Class | 200ft ADA Compliance | 30ft ADA Compliance | 10ft ADA Compliance | True ADA Compliance |
|-----------------------------|--|--|---------------------|------------------|-------------------------|------------------------------|---------------------|-------------|---------------|-------------------------|------------------------|------------------------|------------------------|
| 1 | Trail #14 | Trail #2 JCT Trail #3 | 1 | 67 | 144 | 4 | 4 | 4 | 4 | PASS | FAIL | FAIL | FAIL |
| 2 | Trail #1 JCT Trail #3 | | 2 | 70 | N/A | 1 | 2 | 2 | 1 | PASS | FAIL | FAIL | FAIL |
| 3 | Trail #1 JCT Trail #2 | Trail #4 JCT Trail #9 | 3 | 48 | N/A | 4 | 4 | 4 | 4 | FAIL | FAIL | FAIL | FAIL |
| 4 | Trail #3 JCT Trail #9 | Trail #5 JCT Trail #6 | 4 | 44 | N/A | 4 | 4 | 4 | 4 | FAIL | FAIL | FAIL | FAIL |
| 4 | Trail #3 JCT Trail #9 | Trail #5 JCT Trail #6 | 5 | 44 | N/A | 4 | 4 | 4 | 4 | PASS | PASS | FAIL | FAIL |
| 5 | Trail #4 JCT Trail #6 | Trail #13 JCT Trail #14 | 7 | 31 | N/A | 4 | 4 | 4 | 4 | FAIL | FAIL | FAIL | FAIL |
| 6 | Trail #4 JCT Trail #5 | Trail #7 JCT Trail #12 JCT Trail #16 | 8 | 52 | N/A | 4 | 4 | 4 | 4 | PASS | FAIL | FAIL | FAIL |
| 6 | Trail #4 JCT Trail #5 | Trail #7 JCT Trail #12 JCT Trail #16 | 9 | 52 | N/A | 4 | 4 | 4 | 4 | PASS | FAIL | FAIL | FAIL |
| 7 | Trail #6 JCT Trail #12 JCT | Trail #8 | 10 | 42 | N/A | 4 | 4 | 4 | 4 | FAIL | FAIL | FAIL | FAIL |
| 7 | Trail #6 JCT Trail #12 JCT Trail #16 | Trail #8 | 11 | 42 | N/A | 4 | 4 | 4 | 4 | FAIL | FAIL | FAIL | FAIL |
| 7 | Trail #6 JCT Trail #12 JCT Trail #16 | Trail #8 | 12 | 42 | N/A | 4 | 4 | 3 | 2 | PASS | FAIL | FAIL | FAIL |
| 8 | Trail #7 | Trail #9 JCT Trail #10 | 14 | 47 | N/A | 4 | 4 | 3 | 2 | FAIL | FAIL | FAIL | FAIL |
| 9 | Trail #8 JCT Trail #10 | Trail #3 JCT Trail #4 | 15 | 66 | N/A | 4 | 4 | 4 | 4 | PASS | FAIL | FAIL | FAIL |
| 10 | Trail #8 JCT Trail #9 | Trail #4 | 16 | N/A | N/A | 1 | 1 | 2 | 1 | FAIL | FAIL | FAIL | FAIL |
| 11 | Trail #6 | Trail #7 | 17 | 22 | 100 | 3 | 4 | 3 | 3 | FAIL | FAIL | FAIL | FAIL |
| 11 | Trail #6 | Trail #7 | 18 | 42 | N/A | 3 | 3 | 3 | 3 | PASS | PASS | PASS | FAIL |
| 12 | Trail #6 JCT Trail #7 JCT Trail #16 | Trail #13 JCT Trail #15 | 19 | 58 | N/A | 3 | 3 | 3 | 3 | FAIL | FAIL | FAIL | FAIL |

| Original Trail Number | Original Beg Termini | Original End Termini | New Trail Number | Tread Width (in) | Clearing Height (in) | General (Visual) Class | Pedestrian Class | Horse Class | Bicycle Class | 200ft ADA Compliance | 30ft ADA Compliance | 1 | True ADA Compliance |
|-----------------------------|---|-----------------------------|---------------------|------------------|-------------------------|------------------------------|---------------------|-------------|---------------|-------------------------|------------------------|------|------------------------|
| 13 | Trail #12 JCT Trail #15 | Trail #5 JCT Trail #14 | 20 | 120 | N/A | 5 | 5 | 4 | 5 | PASS | FAIL | FAIL | FAIL |
| 14 | Trail #5 JCT Trail #13 | Parrett Mountain Road | 21 | 120 | N/A | 5 | 4 | 4 | 4 | PASS | FAIL | FAIL | FAIL |
| 14 | Trail #5 JCT Trail #13 | Parrett Mountain Road | 22 | 120 | N/A | 5 | 3 | 3 | 3 | PASS | PASS | FAIL | FAIL |
| 15 | Parking Lot | Trail #12 JCT Trail #13 | 24 | 120 | N/A | 5 | 5 | 4 | 5 | PASS | FAIL | FAIL | FAIL |
| 16 | Trail #6 JCT Trail #7 JCT Trail #12 | Trail #17 JCT Trail #21 | 25 | 62 | N/A | 4 | 4 | 4 | 4 | PASS | PASS | FAIL | FAIL |
| 16 | Trail #6 JCT Trail #7 JCT Trail #12 | Trail #17 JCT Trail #21 | 26 | 62 | N/A | 4 | 4 | 3 | 2 | FAIL | FAIL | FAIL | FAIL |
| 16 | Trail #6 JCT Trail #7 JCT Trail #12 | Trail #17 JCT Trail #21 | 27 | 62 | N/A | 4 | 4 | 3 | 2 | PASS | FAIL | FAIL | FAIL |
| 17 | Trail #16 JCT Trail #21 | Trail #19 JCT Trail #20 | 29 | 23 | N/A | 4 | 4 | 3 | 3 | FAIL | FAIL | FAIL | FAIL |
| 18 | Parking Lot | Trail #19 JCT Trail #26 | 30 | 125 | N/A | 5 | 5 | 4 | 5 | FAIL | FAIL | PASS | FAIL |
| 19 | Trail #18 JCT Trail #26 | Trail #17 JCT Trail #20 | 31 | 36 | N/A | 4 | 4 | 3 | 3 | PASS | FAIL | FAIL | FAIL |
| 19 | Trail #18 JCT Trail #26 | Trail #17 JCT Trail #20 | 32 | 36 | N/A | 3 | 3 | 2 | 2 | PASS | FAIL | FAIL | FAIL |
| 19 | Trail #18 JCT Trail #26 | Trail #17 JCT Trail #20 | 33 | 36 | N/A | 4 | 4 | 3 | 3 | FAIL | FAIL | FAIL | FAIL |
| 20 | Trail #17 JCT Trail #19 | Trail #21 JCT Trail #22 | 34 | 54 | N/A | 3 | 3 | 3 | 3 | FAIL | FAIL | FAIL | FAIL |
| 21 | Trail #20 JCT Trail #22 | Trail #16 JCT Trail #17 | 35 | 57 | 91 | 3 | 3 | 3 | 3 | FAIL | FAIL | FAIL | FAIL |
| 22 | Trail #20 JCT Trail #21 | | 36 | 53 | 84 | 3 | 3 | 3 | 2 | FAIL | FAIL | FAIL | FAIL |
| 23 | Trail #16 | Trail #7 | 37 | 12 | 83 | 3 | 2 | 2 | 2 | PASS | FAIL | FAIL | FAIL |
| 24 | Trail #17 | Trail #19 | 38 | 14 | 99 | 2 | 2 | 2 | 3 | FAIL | FAIL | FAIL | FAIL |

| Original Trail Number | Original Beg Termini | Original End Termini | New Trail Number | Tread Width (in) | Clearing Height (in) | General (Visual) Class | Pedestrian Class | Horse Class | Bicycle Class | 200ft ADA Compliance | 30ft ADA Compliance | | True ADA Compliance |
|-----------------------------|----------------------------|-----------------------------|---------------------|---------------------|-------------------------|------------------------------|---------------------|-------------|---------------|-------------------------|------------------------|------------------------|------------------------|
| 25 | Trail #19 | Trail #26 JCT Trail #27 | 39 | 13 | 91 | 2 | 2 | 2 | 3 | FAIL | FAIL | FAIL | FAIL |
| 26 | Trail #18 JCT Trail #19 | Parrett Mountain Road | 40 | 39 | N/A | 4 | 4 | 4 | 4 | PASS | FAIL | FAIL | FAIL |
| Original Trail Number | Original Beg Termini | Original End | New Trail Number | Tread Width (in) | Clearing Height (in) | General (Visual) Class | Pedestrian Class | Horse Class | Bicycle Class | 200ft ADA Compliance | 30ft ADA Compliance | 10ft ADA Compliance | True ADA Compliance |
| 26 | Trail #18 JCT Trail #19 | Parrett Mountain Road | 41 | 39 | N/A | 4 | 4 | 4 | 4 | PASS | PASS | PASS | FAIL |
| 26 | Trail #18 JCT Trail #19 | Parrett Mountain Road | 42 | 39 | N/A | 4 | 4 | 4 | 4 | FAIL | FAIL | FAIL | FAIL |
| 26 | Trail #18 JCT Trail #19 | Parrett Mountain Road | 43 | 39 | N/A | 4 | 4 | 4 | 4 | PASS | FAIL | FAIL | FAIL |
| 26 | Trail #18 JCT Trail #19 | Parrett Mountain Road | 44 | 39 | N/A | 4 | 4 | 4 | 4 | FAIL | FAIL | FAIL | FAIL |
| 27 | Trail #26 | Trail #25 JCT Trail #26 | 45 | 14 | 84 | 3 | 2 | 2 | 2 | FAIL | FAIL | FAIL | FAIL |
| 28 | Trail #26 | Trail #26 | 46 | 42 | 129 | 2 | 3 | 3 | 2 | FAIL | FAIL | FAIL | FAIL |
| 29 | Trail #74 | Trail #74 | 47 | 57 | N/A | 2 | 3 | 3 | 2 | PASS | PASS | FAIL | FAIL |
| 29 | Trail #74 | Trail #74 | 48 | 57 | N/A | 2 | 3 | 3 | 2 | PASS | PASS | PASS | FAIL |
| 29 | Trail #74 | Trail #74 | 49 | 57 | N/A | 2 | 3 | 3 | 2 | PASS | PASS | FAIL | FAIL |
| 29 | Trail #74 | Trail #74 | 50 | 57 | N/A | 2 | 3 | 3 | 2 | FAIL | FAIL | FAIL | FAIL |
| 29 | Trail #74 | Trail #74 | 51 | 57 | N/A | 2 | 3 | 3 | 2 | PASS | FAIL | FAIL | FAIL |

| Original | Original Beg | Original End | New Trail | Tread Width | Clearing | General | Pedestrian | Horse Class | Bicycle Class | 200ft ADA | 30ft ADA | 10ft ADA | True ADA |
|----------|----------------------------|----------------------------|-----------|-------------|-------------|----------|------------|-------------|---|------------|---------------|----------|-------------|
| Trail | Termini | | Number | | Height (in) | (Visual) | Class | | , | Compliance | Compliance | | Compliance |
| Number | | | | (, | , | Class | | | | | - Compilation | | Compilation |
| 29 | Trail #74 | Trail #74 | 52 | 57 | N/A | 2 | 3 | 3 | 2 | FAIL | FAIL | FAIL | FAIL |
| 29 | Trail #74 | Trail #74 | 53 | 57 | N/A | 2 | 3 | 3 | 2 | FAIL | FAIL | FAIL | FAIL |
| 30 | Trail #29 | Trail #31 | 54 | 12 | 78 | 1 | 2 | 2 | 1 | FAIL | FAIL | FAIL | FAIL |
| 31 | Trail #30 | Trail #29 | 55 | 57 | N/A | 3 | 3 | 3 | 3 | FAIL | FAIL | FAIL | FAIL |
| 31 | Trail #30 | Trail #29 | 56 | 57 | N/A | 3 | 3 | 3 | 3 | PASS | FAIL | FAIL | FAIL |
| 32 | Trail #31 | Trail #29 | 57 | 13 | N/A | 3 | 3 | 3 | 3 | FAIL | FAIL | FAIL | FAIL |
| 33 | Trail #29 | Trail #29 | 58 | 39 | 107 | 3 | 3 | 2 | 2 | FAIL | FAIL | FAIL | FAIL |
| 34 | Trail #29 | Trail #74 | 59 | 10 | N/A | 1 | 1 | 2 | 1 | FAIL | FAIL | FAIL | FAIL |
| 35 | Trail #36 JCT Trail #74 | Trail #59 JCT Trail #68 | 60 | 59 | N/A | 4 | 4 | 4 | 4 | PASS | FAIL | FAIL | FAIL |
| 35 | Trail #36 JCT Trail #74 | Trail #59 JCT Trail #68 | 61 | 59 | N/A | 4 | 4 | 3 | 2 | FAIL | FAIL | FAIL | FAIL |
| 36 | Trail #35 JCT Trail #74 | Trail #37 JCT Trail #55 | 62 | 21 | N/A | 3 | 3 | 3 | 3 | FAIL | FAIL | FAIL | FAIL |
| 36 | Trail #35 JCT Trail #74 | Trail #37 JCT Trail #55 | 63 | 21 | N/A | 3 | 3 | 3 | 3 | FAIL | FAIL | FAIL | FAIL |
| 37 | Trail #36 JCT Trail #55 | Trail #39 JCT Trail #54 | 64 | 26 | N/A | 3 | 3 | 3 | 3 | FAIL | FAIL | FAIL | FAIL |
| 39 | Trail #37 JCT Trail #54 | Trail #40 JCT Trail #50 | 65 | 23 | 77 | 2 | 2 | 2 | 2 | FAIL | FAIL | FAIL | FAIL |
| 40 | Trail #39 JCT Trail #50 | Trail #41 JCT Trail #73 | 66 | 34 | N/A | 3 | 3 | 3 | 3 | PASS | FAIL | FAIL | FAIL |

| Original Trail Number | Original Beg Termini | Original End Termini | New Trail Number | Tread Width (in) | Clearing Height (in) | General (Visual) Class | Pedestrian Class | Horse Class | Bicycle Class | 200ft ADA Compliance | 30ft ADA Compliance | | True ADA Compliance |
|-----------------------------|---|---|---------------------|---------------------|-------------------------|------------------------------|---------------------|-------------|---------------|-------------------------|------------------------|------|------------------------|
| 40 | Trail #39 JCT Trail #50 | Trail #41 JCT Trail #73 | 67 | 34 | N/A | 3 | 3 | 3 | 3 | PASS | FAIL | FAIL | FAIL |
| 41 | Trail #40 JCT Trail #73 | Trail #42 JCT Trail #45 | 68 | 68 | N/A | 3 | 3 | 3 | 3 | FAIL | FAIL | FAIL | FAIL |
| 42 | Trail #41 JCT Trail #45 | Trail #43 JCT Trail #71 | 69 | 28 | N/A | 3 | 3 | 3 | 3 | PASS | PASS | PASS | FAIL |
| 43 | Trail #42 JCT Trail #71 | Trail #44 JCT Trail #47 | 70 | 21 | 102 | 3 | 3 | 3 | 3 | PASS | FAIL | FAIL | FAIL |
| 44 | Trail #43 JCT Trail #47 | Trail #45 JCT Trail #73 | 71 | 29 | N/A | 3 | 3 | 3 | 3 | FAIL | FAIL | FAIL | FAIL |
| 45 | Trail #44 JCT Trail #73 | Trail #41 JCT Trail #42 | 72 | 25 | N/A | 3 | 3 | 3 | 3 | FAIL | FAIL | FAIL | FAIL |
| 46 | Trail #40 | Trail #47 JCT Trail #48 | 73 | 12 | N/A | 2 | 2 | 2 | 1 | FAIL | FAIL | FAIL | FAIL |
| 47 | Trail #46 JCT Trail #48 | Trail #43 JCT Trail #44 | 74 | 38 | N/A | 3 | 3 | 3 | 3 | PASS | PASS | FAIL | FAIL |
| 48 | Trail #46 JCT Trail #47 | Trail #49 JCT Trail #65 | 75 | 30 | 98 | 3 | 3 | 2 | 3 | FAIL | FAIL | FAIL | FAIL |
| 49 | Trail #48 JCT Trail #65 | Trail #50 JCT Trail #51 | 76 | 56 | N/A | 3 | 3 | 2 | 2 | PASS | FAIL | FAIL | FAIL |
| 50 | Trail #49 JCT Trail #50 | Trail #39 JCT Trail #40 | 77 | 44 | N/A | 3 | 3 | 2 | 2 | PASS | FAIL | FAIL | FAIL |
| 51 | Trail #49 JCT Trail #50 | Trail #52 | 78 | 33 | N/A | 3 | 3 | 2 | 2 | FAIL | FAIL | FAIL | FAIL |
| Original Trail Number | Original Beg Termini | Original End Termini | New Trail Number | Tread Width (in) | Clearing Height (in) | General (Visual) Class | Pedestrian Class | Horse Class | Bicycle Class | 200ft ADA Compliance | 30ft ADA Compliance | | True ADA Compliance |
| 51 | Trail #49 JCT Trail #50 | Trail #52 | 79 | 33 | N/A | 3 | 2 | 2 | 1 | PASS | FAIL | FAIL | FAIL |
| 52 | Trail #51 | Trail #53 JCT Trail #54 JCT Trail #60 | 80 | 14 | 96 | 3 | 2 | 2 | 1 | FAIL | FAIL | FAIL | FAIL |
| 53 | Trail #52 JCT Trail #54 JCT Trail #60 | Trail #59 JCT Trail #67 | 81 | 15 | N/A | 4 | 3 | 3 | 3 | PASS | PASS | PASS | FAIL |

| Original Trail Number | Original Beg Termini | Original End Termini | New Trail Number | Tread Width (in) | Clearing Height (in) | General (Visual) Class | Pedestrian Class | Horse Class | Bicycle Class | 200ft ADA Compliance | 30ft ADA Compliance | | True ADA Compliance |
|-----------------------------|---|----------------------------|---------------------|------------------|-------------------------|------------------------------|---------------------|-------------|---------------|-------------------------|------------------------|------|------------------------|
| 54 | Trail #52 JCT Trail #53 JCT Trail #60 | Trail #37 JCT Trail #39 | 82 | 24 | N/A | 3 | 3 | 2 | 2 | FAIL | FAIL | FAIL | FAIL |
| 55 | Trail #36 JCT Trail #37 | Trail #56 | 83 | 35 | N/A | 3 | 3 | 3 | 3 | FAIL | FAIL | FAIL | FAIL |
| 56 | Trail #59 | Trail #57 JCT Trail #58 | 84 | 39 | N/A | 3 | 3 | 3 | 3 | PASS | PASS | FAIL | FAIL |
| 56 | Trail #59 | Trail #57 JCT Trail #58 | 85 | 39 | N/A | 3 | 3 | 3 | 3 | PASS | FAIL | FAIL | FAIL |
| 57 | Trail #56 JCT Trail #58 | Trail #36 | 86 | 12 | 102 | 2 | 1 | 2 | 1 | FAIL | FAIL | FAIL | FAIL |
| 58 | Trail #56 JCT Trail #57 | Trail #35 | 87 | 16 | N/A | 3 | 2 | 2 | 2 | FAIL | FAIL | FAIL | FAIL |
| 59 | Trail #35 JCT Trail #68 | Trail #53 JCT Trail #67 | 88 | 61 | N/A | 3 | 4 | 3 | 3 | PASS | FAIL | FAIL | FAIL |
| 59 | Trail #35 JCT Trail #68 | Trail #53 JCT Trail #67 | 89 | 61 | N/A | 3 | 4 | 3 | 3 | FAIL | FAIL | FAIL | FAIL |
| 60 | Trail #52 JCT Trail #53 JCT Trail #54 | Trail #61 JCT Trail #62 | 90 | 13 | N/A | 3 | 3 | 3 | 2 | FAIL | FAIL | FAIL | FAIL |
| 61 | Trail #60 JCT Trail #62 | Trail #66 JCT Trail #67 | 91 | 67 | N/A | 4 | 4 | 4 | 4 | PASS | FAIL | FAIL | FAIL |
| 62 | Trail #60 JCT Trail #61 | Trail #63 JCT Trail #64 | 92 | 8 | 36 | 2 | 1 | 2 | 1 | FAIL | FAIL | FAIL | FAIL |
| 63 | Trail #62 JCT Trail #64 | Trail #51 | 93 | 13 | N/A | 2 | 1 | 2 | 1 | FAIL | FAIL | FAIL | FAIL |
| 64 | Trail #62 JCT Trail #63 | Trail #66 JCT Trail #65 | 94 | 13 | N/A | 2 | 1 | 2 | 1 | FAIL | FAIL | FAIL | FAIL |
| 65 | Trail #64 JCT Trail #66 | Trail #48 JCT Trail #49 | 95 | 37 | N/A | 3 | 3 | 3 | 3 | PASS | FAIL | FAIL | FAIL |
| 66 | Trail #64 JCT Trail #65 | Trail #61 JCT Trail #67 | 96 | 47 | N/A | 4 | 4 | 3 | 2 | FAIL | FAIL | FAIL | FAIL |
| 66 | Trail #64 JCT Trail #65 | Trail #61 JCT Trail #67 | 97 | 47 | N/A | 4 | 4 | 3 | 3 | PASS | PASS | PASS | FAIL |

| Original Trail Number | Original Beg Termini | Original End Termini | Number | Tread Width (in) | Height (in) | General (Visual) Class | Pedestrian Class | | Bicycle Class | 200ft ADA Compliance | 30ft ADA Compliance | | True ADA Compliance |
|-----------------------------|----------------------------|----------------------------|--------|---------------------|-------------|------------------------------|---------------------|---|---------------|-------------------------|------------------------|------|------------------------|
| 67 | Trail #61 JCT Trail #66 | Trail #53 JCT Trail #59 | 98 | 87 | N/A | 4 | 4 | 3 | 3 | FAIL | FAIL | FAIL | FAIL |
| 68 | Trail #35 JCT Trail #59 | Trailhead Parking Lot | 99 | 20 | N/A | 4 | 4 | 3 | 3 | PASS | PASS | PASS | FAIL |
| 68 | Trail #35 JCT Trail #59 | Trailhead Parking Lot | 100 | 20 | N/A | 4 | 4 | 3 | 3 | PASS | PASS | PASS | FAIL |
| 69 | Trailhead Parking Lot | Trail #66 JCT Trail #70 | 101 | 43 | N/A | 4 | 4 | 3 | 3 | FAIL | FAIL | PASS | FAIL |
| 70 | Trail #66 JCT Trail #69 | Trail #71 JCT Trail #72 | 102 | 60 | N/A | 4 | 4 | 3 | 3 | PASS | PASS | PASS | FAIL |
| 71 | Trail #70 JCT Trail #72 | Trail #42 JCT Trail #43 | 103 | 47 | N/A | 4 | 4 | 4 | 4 | PASS | PASS | PASS | FAIL |
| 71 | Trail #70 JCT Trail #72 | Trail #42 JCT Trail #43 | 104 | 47 | N/A | 4 | 4 | 3 | 3 | FAIL | FAIL | FAIL | FAIL |
| 72 | Trail #71 | Trail #70 JCT Trail #71 | 105 | 34 | N/A | 3 | 3 | 3 | 2 | FAIL | FAIL | FAIL | FAIL |
| 73 | Trail #44 JCT Trail #45 | Trail #40 JCT Trail #41 | 106 | 54 | N/A | 4 | 4 | 4 | 4 | PASS | PASS | FAIL | FAIL |
| 74 | Trail #35 JCT Trail #36 | Trail #29 | 107 | 62 | N/A | 4 | 4 | 3 | 3 | PASS | FAIL | FAIL | FAIL |
| 74 | Trail #35 JCT Trail #36 | Trail #29 | 108 | 62 | N/A | 4 | 4 | 3 | 2 | FAIL | FAIL | FAIL | FAIL |

| Original | Original Beg | Original End | New Trail | Avg Grade |
|----------|------------------------|---------------|-----------|-------------|
| Trail | Termini | Termini | Number | 7.18 0.1110 |
| Number | | | | |
| 1 | Trail #14 | Trail #2 JCT | 1 | 3.69% |
| | | Trail #3 | | |
| | | | | |
| 2 | Trail #1 JCT | | 2 | 1.99% |
| | Trail #3 | | | |
| 3 | Trail #1 JCT | Trail #4 JCT | 3 | 7.45% |
| | Trail #2 | Trail #9 | | |
| | | | | |
| 4 | Trail #3 JCT | Trail #5 JCT | 4 | 8.56% |
| | Trail #9 | Trail #6 | | |
| 4 | Trail #3 JCT | Trail #5 JCT | 5 | 6.03% |
| 4 | Trail #9 | Trail #6 | 3 | 0.03% |
| | 11411#9 | 111411#0 | | |
| 5 | Trail #4 JCT | Trail #13 JCT | 7 | 9.62% |
| | Trail #6 | Trail #14 | | |
| | | | | |
| | Trail #4 JCT | Trail #7 JCT | | |
| 6 | Trail #5 | Trail #12 JCT | 8 | 3.61% |
| | | Trail #16 | | |
| | Trail #4 JCT | Trail #7 JCT | | |
| | Trail #5 | Trail #12 JCT | _ | |
| 6 | 11011113 | Trail #16 | 9 | 7.97% |
| | | 114111120 | | |
| 7 | Trail #6 JCT | Trail #8 | 10 | 5.96% |
| , | Trail #12 JCT | | 10 | 3.3070 |
| _ | Trail #6 JCT | - 11 HO | | 0.400/ |
| 7 | Trail #12 JCT | Trail #8 | 11 | 0.13% |
| | Trail #16 Trail #6 JCT | | | |
| 7 | Trail #6 JCT | Trail #8 | 12 | 11.83% |
| , | Trail #16 | 11411 #6 | 12 | 11.0570 |
| 8 | Trail #7 | Trail #9 JCT | 14 | 10.97% |
| | | Trail #10 | | |
| | | | | |
| 9 | Trail #8 JCT | Trail #3 JCT | 15 | 7.23% |
| | Trail #10 | Trail #4 | | |
| 10 | Trail #8 JCT | Trail #4 | 16 | 12.77% |
| 10 | Trail #9 | 11011#4 | 10 | 12.7770 |
| | 1.1011.113 | | | |
| 11 | Trail #6 | Trail #7 | 17 | 6.77% |
| | | | | |
| 11 | Tro:! #C | T., 1 47 | 10 | 11 240/ |
| 11 | Trail #6 | Trail #7 | 18 | 11.24% |
| | | | | |
| | Trail #6 JCT | Trail #13 JCT | | |
| 12 | Trail #7 JCT | Trail #15 | 19 | 10.25% |
| | Trail #16 | | | |

| Original | Original Beg | Original End | 1 | Avg Grade |
|-----------|------------------|------------------|--------|-----------|
| Trail | Termini | Termini | Number | |
| Number 12 | T :1 !! 4 2 ! CT | T 11 #F 16T | 20 | 2.600/ |
| 13 | Trail #12 JCT | Trail #5 JCT | 20 | 3.68% |
| | Trail #15 | Trail #14 | | |
| | Trail #5 JCT | Parrett | | |
| 14 | Trail #13 | Mountain Road | 21 | 8.31% |
| | Trail #5 JCT | Parrett | | |
| 14 | Trail #13 | Mountain | 22 | 14.14% |
| | 114111125 | Road | | |
| 15 | Parking Lot | Trail #12 JCT | 24 | 3.54% |
| 13 | Turking Lot | Trail #13 | | 3.5470 |
| | Trail #6 JCT | Trail #17 JCT | | |
| 16 | Trail #7 JCT | Trail #21 | 25 | 6.11% |
| - | Trail #12 | 1 | | |
| | Trail #6 JCT | Trail #17 JCT | | |
| 16 | Trail #7 JCT | Trail #21 | 26 | 11.00% |
| - | Trail #12 | 1 | | |
| | Trail #6 JCT | Trail #17 JCT | | |
| 16 | Trail #7 JCT | Trail #21 | 27 | 12.54% |
| | Trail #12 | 11411 #21 | | 22.5 175 |
| 17 | Trail #16 JCT | Trail #19 JCT | 29 | 8.12% |
| 17 | Trail #21 | Trail #20 | 23 | 0.12/0 |
| | 11411#21 | 111411#20 | | |
| 18 | Parking Lot | Trail #19 JCT | 30 | 1.31% |
| | | Trail #26 | | |
| | | | | |
| 19 | Trail #18 JCT | Trail #17 JCT | 31 | 6.23% |
| | Trail #26 | Trail #20 | | |
| 19 | Trail #18 JCT | Trail #17 JCT | 32 | 19.68% |
| | Trail #26 | Trail #20 | | |
| | 1.1411.1120 | 1 | | |
| 19 | Trail #18 JCT | Trail #17 JCT | 33 | 9.66% |
| | Trail #26 | Trail #20 | | |
| | | | | |
| 20 | Trail #17 JCT | Trail #21 JCT | 34 | 11.27% |
| | Trail #19 | Trail #22 | | |
| 21 | Trail #20 JCT | Trail #16 JCT | 35 | 9.07% |
| | Trail #22 | Trail #17 | 33 | 3.0770 |
| | 11011#22 | 11011#1/ | | |
| 22 | Trail #20 JCT | | 36 | 13.80% |
| | Trail #21 | | | |
| 23 | Trail #16 | Trail #7 | 37 | 9.05% |
| - | | | | 213273 |
| 24 | Trail #17 | Trail #19 | 38 | 7.75% |
| | 1 | ı | 1 | |

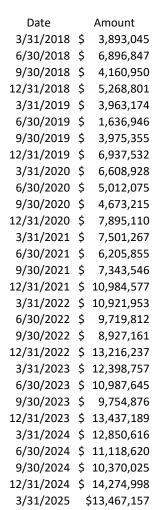
| Original | Original Beg | Original End | New Trail | Avg Grade |
|----------|---------------|---------------|-----------|-----------|
| Trail | Termini | Termini | Number | J |
| Number | | | | |
| | | Trail #26 JCT | | |
| | | Trail #27 | | |
| 25 | Trail #19 | | 39 | 5.92% |
| | | | | |
| | Trail #18 JCT | Parrett | | |
| 26 | Trail #19 | Mountain | 40 | 6.44% |
| | | Road | | |
| Original | Original Beg | Original End | New Trail | Avg Grade |
| Trail | Termini | Termini | Number | _ |
| Number | | | | |
| | Trail #18 JCT | Parrett | | |
| 26 | Trail #19 | Mountain | 41 | 6.06% |
| | | Road | | |
| | Trail #18 JCT | Parrett | | |
| | Trail #19 | Mountain | | |
| 26 | | Road | 42 | 4.99% |
| | | | | |
| | | | | |
| | Trail #18 JCT | Parrett | | |
| 26 | Trail #19 | Mountain | 43 | 5.64% |
| | | Road | | |
| | Trail #18 JCT | Parrett | | |
| | Trail #19 | Mountain | | |
| 26 | | Road | 44 | 3.32% |
| | | | | |
| | | Trail #25 JCT | | |
| | | Trail #26 | | |
| 27 | Trail #26 | | 45 | 10.32% |
| | | | | |
| | | | | |
| 28 | Trail #26 | Trail #26 | 46 | 8.96% |
| | | | | |
| 29 | Trail #74 | Trail #74 | 47 | 4.94% |
| | | | '' | |
| | | | | |
| 29 | Trail #74 | Trail #74 | 48 | 5.37% |
| | | | | |
| | | | | |
| 29 | Trail #74 | Trail #74 | 49 | 6.00% |
| | | | | |
| | | | | 2 |
| 29 | Trail #74 | Trail #74 | 50 | 9.96% |
| | | | | |
| <u> </u> | Tue 11 11 7 4 | T 2 2 2 2 2 | F.4 | 6.200/ |
| 29 | Trail #74 | Trail #74 | 51 | 6.30% |
| | | | | |
| | | | L | |

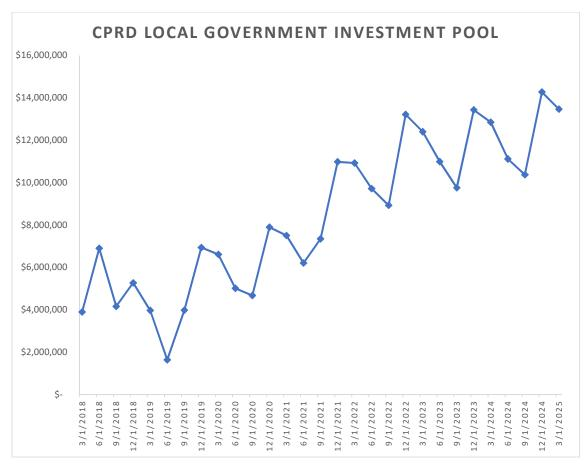
| Original Trail | Original Beg Termini | Original End Termini | New Trail Number | Avg Grade |
|-------------------|----------------------------|----------------------------|---------------------|-----------|
| Number 29 | Trail #74 | Trail #74 | 52 | 8.16% |
| | | | | |
| 29 | Trail #74 | Trail #74 | 53 | 6.04% |
| 30 | Trail #29 | Trail #31 | 54 | 12.97% |
| 31 | Trail #30 | Trail #29 | 55 | 3.09% |
| 31 | Trail #30 | Trail #29 | 56 | 3.62% |
| 32 | Trail #31 | Trail #29 | 57 | 3.60% |
| 33 | Trail #29 | Trail #29 | 58 | 10.33% |
| 34 | Trail #29 | Trail #74 | 59 | 21.63% |
| 35 | Trail #36 JCT Trail #74 | Trail #59 JCT Trail #68 | 60 | 4.60% |
| 35 | Trail #36 JCT Trail #74 | Trail #59 JCT Trail #68 | 61 | 15.63% |
| 36 | Trail #35 JCT Trail #74 | Trail #37 JCT Trail #55 | 62 | 5.95% |
| 36 | Trail #35 JCT Trail #74 | Trail #37 JCT Trail #55 | 63 | 5.73% |
| 37 | Trail #36 JCT Trail #55 | Trail #39 JCT Trail #54 | 64 | 12.11% |
| 39 | Trail #37 JCT Trail #54 | Trail #40 JCT Trail #50 | 65 | 13.58% |
| 40 | Trail #39 JCT Trail #50 | Trail #41 JCT Trail #73 | 66 | 5.69% |

| Original | Original Beg | Original End | New Trail | Avg Grade |
|--------------|---------------|---------------|-----------|------------|
| Trail | Termini | Termini | Number | 7.15 6.446 |
| Number | | | | |
| 40 | Trail #39 JCT | Trail #41 JCT | 67 | 8.57% |
| | Trail #50 | Trail #73 | | |
| 41 | Trail #40 JCT | Trail #42 JCT | 68 | 8.24% |
| | Trail #73 | Trail #45 | | |
| 42 | Trail #41 JCT | Trail #43 JCT | 69 | 4.59% |
| | Trail #45 | Trail #71 | | |
| 43 | Trail #42 JCT | Trail #44 JCT | 70 | 6.48% |
| | Trail #71 | Trail #47 | | |
| 44 | Trail #43 JCT | Trail #45 JCT | 71 | 4.65% |
| | Trail #47 | Trail #73 | | |
| 45 | Trail #44 JCT | Trail #41 JCT | 72 | 10.52% |
| | Trail #73 | Trail #42 | | |
| | | Trail #47 JCT | | |
| 46 | Trail #40 | Trail #48 | 73 | 18.99% |
| 47 | Trail #46 JCT | Trail #43 JCT | 74 | 6.26% |
| | Trail #48 | Trail #44 | | |
| | Trail #46 JCT | Trail #49 JCT | | |
| 48 | Trail #47 | Trail #65 | 75 | 8.40% |
| 49 | Trail #48 JCT | Trail #50 JCT | 76 | 12.52% |
| | Trail #65 | Trail #51 | | |
| | Trail #49 JCT | Trail #39 JCT | | |
| 50 | Trail #50 | Trail #40 | 77 | 12.24% |
| 51 | Trail #49 JCT | Trail #52 | 78 | 12.51% |
| | Trail #50 | | | |
| Original | Original Beg | Original End | | Avg Grade |
| Trail | Termini | Termini | Number | |
| Number 51 | Trail #49 JCT | Trail #52 | 79 | 16.19% |
| | Trail #50 | 11811#32 | 79 | 10.1976 |
| | | Trail #53 JCT | | |
| 1 | | Trail #54 JCT | | |
| 52 | Trail #51 | Trail #60 | 80 | 10.48% |
| | Trail #52 JCT | Trail #59 JCT | | |
| 53 | Trail #54 JCT | Trail #67 | 81 | 2.69% |
| | Trail #60 | | | |

| Original | Original Beg | Original End | New Trail | Avg Grade |
|----------|-------------------------|---------------|-----------|-----------|
| Trail | Termini | Termini | Number | |
| Number | | | | |
| | Trail #52 JCT | Trail #37 JCT | | |
| 54 | Trail #53 JCT | Trail #39 | 82 | 13.71% |
| | Trail #60 | T 11 HEG | 02 | 4.050/ |
| 55 | Trail #36 JCT | Trail #56 | 83 | 4.06% |
| | Trail #37 | | | |
| 56 | Trail #59 | Trail #57 JCT | 84 | 8.05% |
| | | Trail #58 | | |
| 56 | Trail #59 | Trail #57 JCT | 85 | 4.86% |
| | | Trail #58 | | |
| 57 | Trail #56 JCT | Trail #36 | 86 | 22.60% |
| | Trail #58 | | | |
| 58 | Trail #56 JCT | Trail #35 | 87 | 3.65% |
| | Trail #57 | | | |
| 59 | Trail #35 JCT | Trail #53 JCT | 88 | 4.76% |
| | Trail #68 | Trail #67 | | |
| 59 | Trail #35 JCT | Trail #53 JCT | 89 | 7.95% |
| | Trail #68 | Trail #67 | | |
| | Trail #52 JCT | Trail #61 JCT | | |
| 60 | Trail #53 JCT | Trail #62 | 90 | 11.14% |
| 61 | Trail #54 Trail #60 JCT | Trail #66 JCT | 91 | 3.76% |
| 01 | Trail #62 | Trail #67 | 91 | 3.70% |
| 62 | Trail #60 JCT | Trail #63 JCT | 92 | 21.44% |
| 02 | Trail #61 | Trail #64 | 92 | 21.44% |
| | | | | |
| 63 | Trail #62 JCT | Trail #51 | 93 | 14.41% |
| | Trail #64 | | | |
| 64 | Trail #62 JCT | Trail #66 JCT | 94 | 22.75% |
| | Trail #63 | Trail #65 | | |
| 65 | Trail #64 JCT | Trail #48 JCT | 95 | 5.62% |
| | Trail #66 | Trail #49 | | |
| | Trail #64 JCT | Trail #61 JCT | | |
| | Trail #65 | Trail #67 | | |
| 66 | | | 96 | 15.10% |
| | | | | |
| - | Trail #64 JCT | Trail #61 JCT | 0.7 | 4.400/ |
| 66 | Trail #65 | Trail #67 | 97 | 4.10% |

| Original | Original Beg | Original End | New Trail | Avg Grade |
|----------|-----------------------|---------------|-----------|-----------|
| Trail | Termini | Termini | Number | |
| Number | | | | |
| 67 | Trail #61 JCT | Trail #53 JCT | 98 | 10.12% |
| | Trail #66 | Trail #59 | | |
| 68 | Trail #35 JCT | Trailhead | 99 | 9.55% |
| | Trail #59 | Parking Lot | | |
| 68 | Trail #35 JCT | Trailhead | 100 | 4.58% |
| | Trail #59 | Parking Lot | | |
| | Trailhead Parking Lot | Trail #66 JCT | | |
| 69 | | Trail #70 | 101 | 6.42% |
| 09 | | | 101 | 0.42% |
| | Trail #66 JCT | Trail #71 JCT | | |
| 70 | Trail #69 | Trail #72 | 102 | 3.89% |
| 71 | Trail #70 JCT | Trail #42 JCT | 103 | 4.53% |
| | Trail #72 | Trail #43 | | |
| 71 | Trail #70 JCT | Trail #42 JCT | 104 | 5.79% |
| | Trail #72 | Trail #43 | | |
| 72 | Trail #71 | Trail #70 JCT | 105 | 6.92% |
| | | Trail #71 | | |
| 73 | Trail #44 JCT | Trail #40 JCT | 106 | 1.39% |
| | Trail #45 | Trail #41 | | |
| 74 | Trail #35 JCT | Trail #29 | 107 | 9.82% |
| | Trail #36 | | | |
| 74 | Trail #35 JCT | Trail #29 | 108 | 13.64% |
| | Trail #36 | | | |





Data provided by the Oregon Treasury Department for - "The Local Government Investment Pool - CPRD Balances" All graphed values are for the end of month balances .

IMPORTANT DETAIL

In order to insert a suggestion that uses a PivotTable or formula, your data was organized in columns with a single header row.

Quarterly fund ba Chehalem Parks and Recreation

| • | |
|------------|------------------|
| 3/31/2018 | \$3,893,045 |
| 6/30/2018 | \$6,896,847 |
| 9/30/2018 | \$4,160,950 |
| 12/31/2018 | \$5,268,801 |
| 3/31/2019 | \$3,963,174 |
| 6/30/2019 | \$1,636,946 |
| 9/30/2019 | \$3,975,355 |
| 12/31/2019 | \$6,937,532 |
| 3/31/2020 | \$6,608,928 |
| 6/30/2020 | \$5,012,075 |
| 9/30/2020 | \$4,673,215 |
| 12/31/2020 | \$7,895,110 |
| 3/31/2021 | \$7,501,267 |
| 6/30/2021 | \$6,205,855 |
| 9/30/2021 | \$7,343,546 |
| 12/31/2021 | \$10,984,577 |
| 3/31/2022 | \$10,921,953 |
| 6/30/2022 | \$9,719,812 |
| 9/30/2022 | \$8,927,161 |
| 12/31/2022 | \$13,216,237 |
| 3/31/2023 | \$12,398,757 |
| 6/30/2023 | \$10,987,645 |
| 9/30/2023 | \$9,754,876 |
| 12/31/2023 | \$13,437,189 |
| 3/31/2024 | \$12,850,616 |
| 6/30/2024 | \$ 11,118,620 |
| 9/30/2024 | \$ 10,370,025 |
| 12/31/2024 | \$ 14,274,998 |
| | |